

HARVESTING STRUCTURES

FIRST FLOOR PLAN SECOND FLOOR PLAN

EXISTING BUILDING TO BE DISMANTLED -6.00(20**'**0"

Block : KASTURI (AS LESSEE)

Floor Name	Total Built Up Area (Sq.mt.)	Proposed FAR Area (Sq.mt.)	Total FAR Area (Sq.mt.)	Tnmt (No.)	
	· · /	Resi.	` ' /		
Second Floor	24.09	24.09	24.09	00	
First Floor	27.42	27.42	27.42	00	
Ground Floor	27.82	27.82	27.82	01	
Total:	79.33	79.33	79.33	01	
Total Number of Same					
Blocks	1				
:					
Total:	79.33	79.33	79.33	01	

SCHEDULE OF JOINERY:

BLOCK NAME	NAME	LENGTH	HEIGHT	NOS
KASTURI (AS LESSEE)	D1	0.76	2.10	03
KASTURI (AS LESSEE)	D	0.90	2.10	03

SCHEDULE OF JOINERY:

BLOCK NAME	NAME	LENGTH	HEIGHT	NOS
KASTURI (AS LESSEE)	V	1.00	0.70	02
KASTURI (AS LESSEE)	W	1.80	1.67	12

UnitBUA Table for Block :KASTURI (AS LESSEE)

TI OOD	Nama	LinitDLIA Typo	LIn:ADLIA Anna	Carnot Aroa	No. of Dooms	No of Tanamant
FLOOR	Name	UnitBUA Type	UnitBUA Area	Carpet Area	No. of Rooms	No. of Tenement
GROUND	SPLIT 1	FLAT	79.33	35.45	,	4
FLOOR PLAN	SPLII I	FLAT	19.55	35.45		'
FIRST FLOOR	SPLIT 1	FLAT	0.00	0.00	2	0
PLAN	SPLII I	FLAI	0.00	0.00		U
SECOND	SPLIT 1	FLAT	0.00	0.00	1	0
FLOOR PLAN	SPLII I	FLAT	0.00	0.00	I	U
Total:	-	-	79.33	35.45	5	1

Block USE/SUBUSE Details

Block Name	Block Use	Block SubUse	Block Structure	Block Land Use Category
KASTURI (AS LESSEE)	Residential	Plotted Resi development	Bldg upto 11.5 mt. Ht.	R

Required Parking(Table 7a)

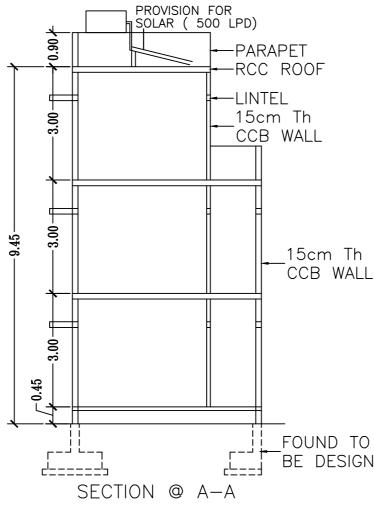
Block	Type	SubUse	Area	Ur	nits		Car	
Name	Турс	Subose	(Sq.mt.)	Reqd.	Prop.	Reqd./Unit	Reqd.	Prop.
(AS LESSEE)	Residential	Plotted Resi development	50 - 225	1	-	1	1	-
	Total :		-	-	-	-	1	0

Parking Check (Table 7b)

Vehicle Type	R	eqd.	Achieved		
verlicle rype	No.	Area (Sq.mt.)	No.	Area (Sq.mt.)	
Car	1	13.75	0	0.00	
Total Car	1	13.75	0	0.00	
TwoWheeler	-	13.75	0	0.00	
Other Parking	-	-	-	0.00	
Total		27.50	0.00	•	

FAR &Tenement Details

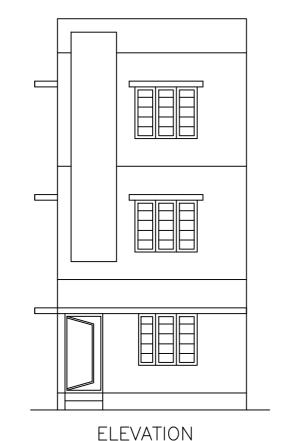
	Block	No. of Same Bldg	Total Built Up Area (Sq.mt.)	Proposed FAR Area (Sq.mt.) Resi.	Total FAR Area (Sq.mt.)	Tnmt (No.)
- 1	ASTURI (AS ESSEE)	1	79.33	79.33	79.33	01
Gr	and Total:	1	79.33	79.33	79.33	1.00



5.6M R O A D

SITE PLAN

(SCALE 1:200)



Approval Condition:

This Plan Sanction is issued subject to the following conditions

- 1. Sanction is accorded for the Residential Building at 8, No.8, Hanuman Nagar Slum, Bangalore. a). Consist of 1Ground + 2 only.
- 2. Sanction is accorded for Residential use only. The use of the building shall not be deviated to any
- 3.0.00 area reserved for car parking shall not be converted for any other purpose.
- 4.Development charges towards increasing the capacity of water supply, sanitary and power main has to be paid to BWSSB and BESCOM if any.
- 5.Necessary ducts for running telephone cables, cubicles at ground level for postal services & space for dumping garbage within the premises shall be provided.
- 6. The applicant shall INSURE all workmen involved in the construction work against any accident / untoward incidents arising during the time of construction.
- 7. The applicant shall not stock any building materials / debris on footpath or on roads or on drains. The debris shall be removed and transported to near by dumping yard. 8. The applicant shall maintain during construction such barricading as considered necessary to

prevent dust, debris & other materials endangering the safety of people / structures etc. in

- 9. The applicant shall plant at least two trees in the premises.
- 10.Permission shall be obtained from forest department for cutting trees before the commencement
- 11.License and approved plans shall be posted in a conspicuous place of the licensed premises. The building license and the copies of sanctioned plans with specifications shall be mounted on
- a frame and displayed and they shall be made available during inspections. 12.If any owner / builder contravenes the provisions of Building Bye-laws and rules in force, the
- Architect / Engineer / Supervisor will be informed by the Authority in the first instance, warned in the second instance and cancel the registration if the same is repeated for the third time. 13. Technical personnel, applicant or owner as the case may be shall strictly adhere to the duties and responsibilities specified in Schedule - IV (Bye-law No. 3.6) under sub section IV-8 (e) to (k).

14. The building shall be constructed under the supervision of a registered structural engineer.

- 15.On completion of foundation or footings before erection of walls on the foundation and in the case of columnar structure before erecting the columns "COMMENCEMENT CERTIFICATE" shall be obtained. 16.Drinking water supplied by BWSSB should not be used for the construction activity of the building. 17. The applicant shall ensure that the Rain Water Harvesting Structures are provided & maintained in good repair for storage of water for non potable purposes or recharge of ground water at all times
- having a minimum total capacity mentioned in the Bye-law 32(a). 18.If any owner / builder contravenes the provisions of Building Bye-laws and rules in force, the authority will inform the same to the concerned registered Architect / Engineers / Supervisor in the first instance, warn in the second instance and cancel the registration of the professional if the same
- 19. The Builder / Contractor / Professional responsible for supervision of work shall not shall not materially and structurally deviate the construction from the sanctioned plan, without previous approval of the authority. They shall explain to the owner s about the risk involved in contravention of the provisions of the Act, Rules, Bye-laws, Zoning Regulations, Standing Orders and Policy Orders of
- 20.In case of any false information, misrepresentation of facts, or pending court cases, the plan
- Special Condition as per Labour Department of Government of Karnataka vide ADDENDUM (HosadaagiHoodike) Letter No. LD/95/LET/2013, dated: 01-04-2013 :

Applicant / Builder / Owner / Contractor and the construction workers working in the construction site with the "Karnataka Building and Other Construction workers Welfare Board"should be strictly adhered to

- 2.The Applicant / Builder / Owner / Contractor should submit the Registration of establishment and list of construction workers engaged at the time of issue of Commencement Certificate. A copy of the same shall also be submitted to the concerned local Engineer in order to inspect the establishment and ensure the registration of establishment and workers working at construction site or work place. 3. The Applicant / Builder / Owner / Contractor shall also inform the changes if any of the list of workers engaged by him.
- 4.At any point of time No Applicant / Builder / Owner / Contractor shall engage a construction worker in his site or work place who is not registered with the "Karnataka Building and Other Construction workers Welfare Board".

- 1.Accommodation shall be provided for setting up of schools for imparting education to the children o f construction workers in the labour camps / construction sites.
- FOUND TO 2.List of children of workers shall be furnished by the builder / contractor to the Labour Department BE DESIGN Which is manualory.

 3.Employment of child labour in the construction activities strictly prohibited.
 - 4. Obtaining NOC from the Labour Department before commencing the construction work is a must. 5.BBMP will not be responsible for any dispute that may arise in respect of property in question. 6.In case if the documents submitted in respect of property in question is found to be false or fabricated, the plan sanctioned stands cancelled automatically and legal action will be initiated.



PLOT BOUNDARY ABUTTING ROAD

PROPOSED WORK (COVERAGE AREA)

EXISTING (To be retained) EXISTING (To be demolished)



SCALE: 1:100

AREA STATEMENT (BBMP)	VERSION NO.: 1.0.11	
ARLA STATEWENT (BBWF)	VERSION DATE: 01/11/2018	
PROJECT DETAIL:	•	
Authority: BBMP	Plot Use: Residential	
Inward_No: BBMP/Ad.Com./EST/1198/19-20	Plot SubUse: Plotted Resi development	
Application Type: Suvarna Parvangi	Land Use Zone: Residential (Main)	
Proposal Type: Building Permission	Plot/Sub Plot No.: 8	
Nature of Sanction: New	City Survey No.: 8	
Location: Ring-II	Khata No. (As per Khata Extract): 8	
Building Line Specified as per Z.R: NA	PID No. (As per Khata Extract): 74-7-8	
Zone: East	Locality / Street of the property: No.8,Hanuman N	agar Slum
Ward: Ward-058		
Planning District: 206-Indiranagar		
AREA DETAILS:		SQ.MT.
AREA OF PLOT (Minimum)	(A)	45.72
NET AREA OF PLOT	(A-Deductions)	45.72
COVERAGE CHECK		
Permissible Coverage area (7)	,	34.29
Proposed Coverage Area (60.	,	27.82
Achieved Net coverage area (,	27.82
Balance coverage area left (1	4.15 %)	6.47
FAR CHECK		
Permissible F.A.R. as per zoni	ng regulation 2015 (1.75)	80.01
Additional F.A.R within Ring I	and II (for amalgamated plot -)	0.00
Allowable TDR Area (60% of F	Perm.FAR)	0.00
Premium FAR for Plot within Impact Zone (-)		0.00
Total Perm. FAR area (1.75)		80.01
Residential FAR (100.00%)		79.33
Proposed FAR Area		79.33
Achieved Net FAR Area (1.74	.)	79.33
Balance FAR Area (0.01)		0.68
BUILT UP AREA CHECK	<u>, </u>	
Proposed BuiltUp Area		79.33
Achieved BuiltUp Area		79.33
roval Date : 12/27/2010 1:50:0/ PM		

Approval Date: 12/27/2019 1:50:04 PM

Payment Details

	Sr No.	Challan Number	Receipt Number	Amount (INR)	Payment Mode	Transaction Number	Payment Date	Remark
	1	BBMP/29330/CH/19-20	BBMP/29330/CH/19-20	357	Online		12/06/2019 9:35:57 PM	-
		No.	Head			Amount (INR)	Remark	
		1	Scrutiny Fee			357	-	
Ξ								

OWNER / GPA HOLDER'S SIGNATURE

OWNER'S ADDRESS WITH ID

NUMBER & CONTACT NUMBER :

Kasturi as Lessee No.8, Hanuman Nagar Slum No.8, Hanuman Nagar Slum



ARCHITECT/ENGINEER

/SUPERVISOR 'S SIGNATURE

Harinag.S.P #66, Dharmaraja Koil Street,

Shivajinagar. #66, Dharmaraja Koil Stree

, Shivajinagar. BCC/BL-3.6/E:3384:09-10



PROJECT TITLE:

PLAN FOR PROPOSED RESIDENTIAL BUILDING AT NO.8, HANUMAN NAGAR SLUM, WARD NO.58 (OLD 74) BANGALORE

DRAWING TITLE:

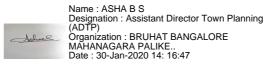
1043578086-30-11-2019 10-02-58\$_\$20X25

GFS1K

SHEET NO: 1

The plans are approved in accordance with the acceptance for approval by the Assistant Director of town planning (EAST) on date: 27/12/2019 vide lp number: BBMP / Ad. Com. / FST / 1198 / 19 – 20 subject to terms and conditions laid down along with this building plan approval. Validity of this approval is two years from the date of issue.

Denale JUB



ASSISTANT DIRECTOR OF TOWN PLANNING (EAST

BHRUHAT BENGALURU MAHANAGARA PALIKE